




See More Online

# **KFB:** Key Facts For Buyers

A Guide to This Property & the Local Area

### Monday 02<sup>nd</sup> December 2024



### 29, HORN LANE, PLYMOUTH, PL9

#### Lang Town & Country

6 The Broadway Plymstock Plymouth PL9 7AU 01752 456000 Natalie@langtownandcountry.com www.langtownandcountry.com





### Property **Overview**





#### Property

Туре:	Flat / Mais
Bedrooms:	2
Plot Area:	0.02 acres
Year Built :	2010
Council Tax :	Band B
Annual Estimate:	£1,723
Title Number:	DN599583

t / Maisonette 2 acres 10 nd B 723 1599583 Tenure: Start Date: End Date: Lease Term: Term Remaining: Leasehold 25/03/2010 01/01/2134 125 years from 1 January 2009 109 years

#### Local Area

Local Authority: City of plym	
<b>Conservation Area:</b>	No
Flood Risk:	
• Rivers & Seas	No Risk
<ul> <li>Surface Water</li> </ul>	High

**Estimated Broadband Speeds** (Standard - Superfast - Ultrafast)



**1000** mb/s





Mobile Coverage:

(based on calls indoors)



Satellite/Fibre TV Availability:



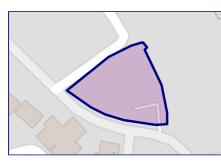




### Property Multiple Title Plans



#### Freehold Title Plan



DN31696

#### Leasehold Title Plan



#### DN599583

Start Date:25/03/2010End Date:01/01/2134Lease Term:125 years from 1 January 2009Term Remaining:109 years



### Area **Schools**



Cattedown	Road 3 A379 Romphyert Road	4 Hercules Road
Contenuer Contestion	Plymsto	Stanborougn <sub>Road</sub>
Turnchapel	Goosewell	Furzehatt Road
Be Hooe Rot		

		Nursery	Primary	Secondary	College	Private
•	Plymstock School Ofsted Rating: Good   Pupils: 1671   Distance:0.28					
2	Goosewell Primary Academy Ofsted Rating: Good   Pupils: 419   Distance:0.32					
3	Pomphlett Primary School Ofsted Rating: Good   Pupils: 424   Distance:0.5					
4	Morley Meadow Primary School Ofsted Rating: Good   Pupils: 224   Distance:0.53					
5	Coombe Dean School Ofsted Rating: Good   Pupils: 995   Distance:0.63					
6	Oreston Community Academy Ofsted Rating: Good   Pupils: 419   Distance:0.84					
Ø	Elburton Primary School Ofsted Rating: Outstanding   Pupils: 465   Distance:0.96		<b>V</b>			
3	Hooe Primary Academy Ofsted Rating: Good   Pupils: 212   Distance:1.18					



### Area **Schools**



Lower Compton Milehouse	16 ford A374	Merafield Plympton Chaddlewood Lang.
Stoke Pennycomeguick		Maurice
Greenbank 12 des	Int Gould Chelson Meadow	A38 Devon Expressway
t Plymouth 15 10		
Barbican Cattedown West Hoe	A379	o erford
The Barbican & Royal William Yard Grewoter Turnchape	Oreston Plym.	Elburton Village

		Nursery	Primary	Secondary	College	Private
Ŷ	Sherford Vale School & Nursery Ofsted Rating: Good   Pupils: 258   Distance:1.51					
10	Prince Rock Primary School Ofsted Rating: Outstanding   Pupils: 408   Distance:1.51					
1	Lipson Co-operative Academy Ofsted Rating: Good   Pupils: 1102   Distance:1.85					
12	Salisbury Road Primary School Ofsted Rating: Good   Pupils: 381   Distance:1.92		$\checkmark$			
13	Laira Green Primary School Ofsted Rating: Good   Pupils: 230   Distance:1.93		$\checkmark$			
14	Lipson Vale Primary School Ofsted Rating: Good   Pupils: 405   Distance:2.03					
(15)	Holy Cross Catholic Primary School Ofsted Rating: Good   Pupils: 306   Distance:2.11					
16	High View School Ofsted Rating: Outstanding   Pupils: 356   Distance:2.17					



### Area Transport (National)





#### National Rail Stations

Pin	Name	Distance
	Plymouth Rail Station	2.76 miles
2	Devonport Rail Station	3.88 miles
3	Dockyard (Plymouth) Rail Station	4.2 miles



### 

#### Trunk Roads/Motorways

Pin	Name	Distance
	M5 J31	33.59 miles
2	M5 J30	36.75 miles
3	M5 J29	37.58 miles
4	M5 J28	46.49 miles

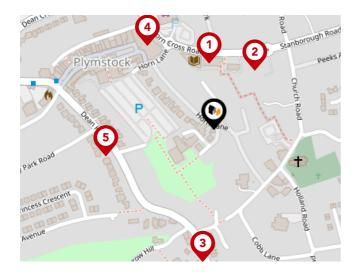
#### Airports/Helipads

Pin	Name	Distance
1	Glenholt	4.49 miles
2	Exeter Airport	39.16 miles
3	St Mawgan	40.89 miles
4	Joppa	72.11 miles



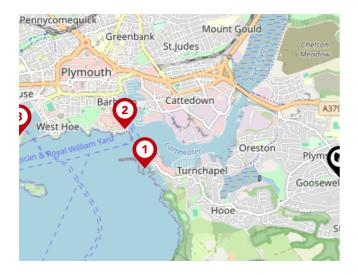
### Area Transport (Local)





#### Bus Stops/Stations

Pin	Name	Distance
	Plymstock Library	0.08 miles
2	Maple Court	0.09 miles
3	Church Road	0.16 miles
4	Broadway East	0.13 miles
5	Berry Park Road	0.13 miles



#### Ferry Terminals

Pin	Name	Distance
1	Plymouth Mount Batten Ferry Landing	1.84 miles
2	Plymouth (Barbican) Landing Stage	2.08 miles
3	Plymouth Ferry Terminal	3.05 miles



### Agent **Disclaimer**



#### Important - Please Read

These particulars do not constitute any part of an offer or contract. All statements in these details are made without liability on the part of Lang Town & Country or the seller.

They should not be relied upon as a statement or representation of fact and, although believed to be correct, are not guaranteed and form no part of an offer or contract. Any intending buyers must satisfy themselves as to their correctness.

Please note that all appliances and heating systems are not tested by Lang Town & Country and therefore no warranties can be given as to their good working order.



### Lang Town & Country **Data Quality**

We are committed to comprehensive property data being made available upfront to make the home buying and selling process quicker, easier and cheaper. This is why we have partnered with Sprift, the UK's leading supplier of propertyspecific data.



## Contains public sector information licensed under the Open Government License v3.0

The information contained within this report is for general information purposes only and to act as a guide to the best way to market your property for the asking price.

Sprift Technologies Ltd aggregate this data from a wide variety of sources and while we endeavour to keep the information up to date and correct, we make no representations or warranties of any kind, express or implied, about the completeness, accuracy, reliability, of the information or related graphics contained within this report for any purpose.

Any reliance you place on such information is therefore strictly at your own risk. In no event will we be liable for any loss or damage including without limitation, indirect or consequential loss or damage, or any loss or damage whatsoever arising from loss of data or profits arising out of, or in connection with, the use of this report.



#### Lang Town & Country

6 The Broadway Plymstock Plymouth PL9 7AU 01752 456000 Natalie@langtownandcountry.com www.langtownandcountry.com











Agency





Office for National Statistics





Valuation Office Agency

