




KFB: Key Facts For Buyers

A Guide to This Property & the Local Area

Tuesday 19th November 2024



STANGRAY AVENUE, PLYMOUTH, PL4

Lang Town & Country

6 The Broadway Plymstock Plymouth PL9 7AU 01752 456000

Natalie@langtownandcountry.com www.langtownandcountry.com









Property **Overview**









Property

Terraced Type:

Bedrooms: 3

Council Tax: Band B **Annual Estimate:** £1,723

Local Area

Local Authority: City of plymouth

Conservation Area:

Flood Risk:

• Rivers & Seas

Surface Water

No Risk

Low

Estimated Broadband Speeds

(Standard - Superfast - Ultrafast)

14 mb/s 160

1000 mb/s

mb/s





Mobile Coverage:

(based on calls indoors)













Satellite/Fibre TV Availability:











Area **Schools**

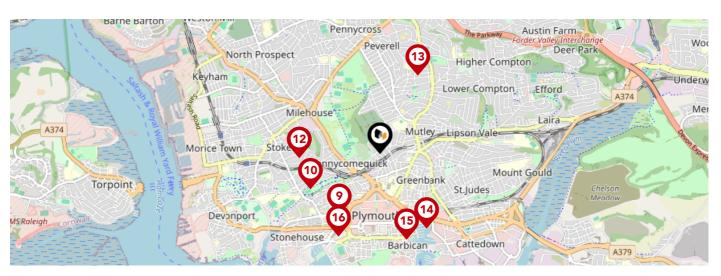




		Nursery	Primary	Secondary	College	Private
1	Plymouth College Ofsted Rating: Not Rated Pupils: 513 Distance:0.27			\checkmark		
2	Plymouth High School for Girls Ofsted Rating: Good Pupils: 816 Distance:0.31			✓		
3	Hyde Park Junior School Ofsted Rating: Good Pupils: 355 Distance:0.32		\checkmark			
4	Hyde Park Infants' School Ofsted Rating: Not Rated Pupils: 243 Distance:0.32		✓			
5	Fletewood School at Derry Villas Ofsted Rating: Good Pupils: 58 Distance: 0.32		V			
6	Mount Street Primary School Ofsted Rating: Good Pupils: 258 Distance: 0.56		▽			
7	Pilgrim Primary Academy Ofsted Rating: Outstanding Pupils: 390 Distance:0.57		✓			
8	Arts University Plymouth Ofsted Rating: Good Pupils:0 Distance:0.62			\checkmark		

Area **Schools**



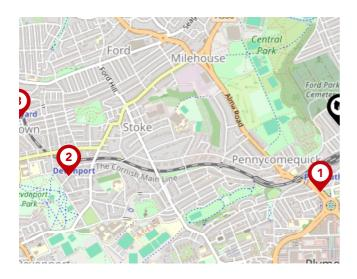


		Nursery	Primary	Secondary	College	Private
9	The Cathedral School of St Mary Ofsted Rating: Requires improvement Pupils: 109 Distance:0.7		\checkmark			
10	Stuart Road Primary Academy Ofsted Rating: Good Pupils: 189 Distance: 0.74		lacksquare			
11)	Scott Medical and Healthcare College Ofsted Rating: Good Pupils: 233 Distance:0.77			\checkmark		
12	Stoke Damerel Community College Ofsted Rating: Good Pupils: 1301 Distance:0.77			lacksquare		
13	King's School Ofsted Rating: Not Rated Pupils: 298 Distance:0.82		\checkmark			
14)	Holy Cross Catholic Primary School Ofsted Rating: Good Pupils: 306 Distance:0.83		▽			
1 5	ACE Schools Plymouth Ofsted Rating: Good Pupils: 233 Distance: 0.85			\checkmark		
16	St Peter's CofE Primary School Ofsted Rating: Good Pupils: 154 Distance: 0.87		\checkmark			

Area

Transport (National)





National Rail Stations

Pin	Name	Distance
1	Plymouth Rail Station	0.33 miles
2	Devonport Rail Station	1.3 miles
3	Dockyard (Plymouth) Rail Station	1.52 miles



Trunk Roads/Motorways

Pin	Name	Distance	
•	M5 J31	34.41 miles	
2	M5 J30	37.55 miles	
3	M5 J29	38.32 miles	
4	M5 J28	46.95 miles	



Airports/Helipads

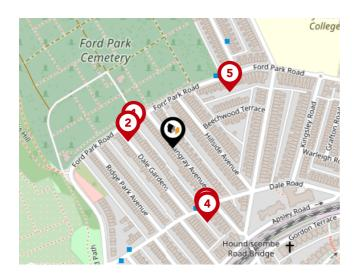
Pin	Name	Distance	
•	Glenholt	3.13 miles	
2	Exeter Airport	39.98 miles	
3	St Mawgan	38.33 miles	
4	Joppa	70.22 miles	



Area

Transport (Local)





Bus Stops/Stations

Pin	Name	Distance
1	Ford Park Road Cemetery	0.05 miles
2	Dale Gardens	0.05 miles
3	Stangray Avenue	0.09 miles
4	Maple Grove	0.1 miles
5	Ford Park Road	0.1 miles



Ferry Terminals

Pin	Name	Distance
1	Plymouth (Barbican) Landing Stage	1.17 miles
2	Plymouth Ferry Terminal	1.35 miles
3	Plymouth Stonehouse Ferry Terminal	1.51 miles



Agent **Disclaimer**



Important - Please Read

These particulars do not constitute any part of an offer or contract. All statements in these details are made without liability on the part of Lang Town & Country or the seller.

They should not be relied upon as a statement or representation of fact and, although believed to be correct, are not guaranteed and form no part of an offer or contract. Any intending buyers must satisfy themselves as to their correctness.

Please note that all appliances and heating systems are not tested by Lang Town & Country and therefore no warranties can be given as to their good working order.



Lang Town & Country **Data Quality**

We are committed to comprehensive property data being made available upfront to make the home buying and selling process quicker, easier and cheaper. This is why we have partnered with Sprift, the UK's leading supplier of property-specific data.



Contains public sector information licensed under the Open Government License v3.0

The information contained within this report is for general information purposes only and to act as a guide to the best way to market your property for the asking price.

Sprift Technologies Ltd aggregate this data from a wide variety of sources and while we endeavour to keep the information up to date and correct, we make no representations or warranties of any kind, express or implied, about the completeness, accuracy, reliability, of the information or related graphics contained within this report for any purpose.

Any reliance you place on such information is therefore strictly at your own risk. In no event will we be liable for any loss or damage including without limitation, indirect or consequential loss or damage, or any loss or damage whatsoever arising from loss of data or profits arising out of, or in connection with, the use of this report.



Lang Town & Country

6 The Broadway Plymstock Plymouth PL9 7AU

01752 456000

Natalie@langtownandcountry.com www.langtownandcountry.com





















