




See More Online

## **KFB:** Key Facts For Buyers

A Guide to This Property & the Local Area

Monday 04<sup>th</sup> November 2024



**DENMARK STREET, DISS, IP22** 

#### Whittley Parish | Diss

4-6 Market Hill Diss IP22 4JZ 01379640808 admin@whittleyparish.com https://www.whittleyparish.com/









### Property **Overview**







Tenure:



Freehold

#### **Property**

Type: Semi-Detached

**Bedrooms:** 

0.02 acres Plot Area: Year Built: Before 1900 **Council Tax:** Band B

**Annual Estimate:** £1,756 **Title Number:** NK521255

#### **Local Area**

Norfolk **Local Authority: Conservation Area:** Diss

Flood Risk:

• Rivers & Seas No Risk • Surface Water Medium **Estimated Broadband Speeds** 

(Standard - Superfast - Ultrafast)

44 10000 mb/s mb/s

mb/s

#### Mobile Coverage:

(based on calls indoors)









Satellite/Fibre TV Availability:



















## Planning History **This Address**



Planning records for: Denmark Street, Diss, IP22

**Reference - 23/00084/D** 

**Decision:** Decided

Date: 23rd January 2023

#### Description:

Details of Condition 7 highway design works for revisions to site access, works in the highway, dropped kerbs etc. of previous permission 17/01091/F.

#### Reference - 2023/0104

**Decision:** Decided

Date: 23rd January 2023

#### Description:

Relocate bathroom to upstairs, reconfigure existing staircase. Installation of central heating system. Replacement of extension roof, front and rear windows and door to front elevation

## Gallery **Photos**



















## Gallery **Photos**






















# Gallery **Photos**















### **DENMARK STREET, DISS, IP22**



## Area **Schools**

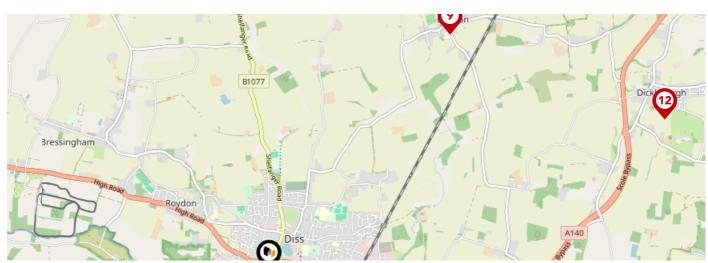




		Nursery	Primary	Secondary	College	Private
1	Diss Church of England Junior Academy Ofsted Rating: Good   Pupils: 189   Distance:0.38		$\checkmark$			
2	Diss Infant Academy and Nursery Ofsted Rating: Requires improvement   Pupils: 116   Distance:0.55		<b>✓</b>			
3	Diss High School Ofsted Rating: Good   Pupils: 941   Distance:0.61			$\overline{\checkmark}$		
4	Palgrave Church of England Primary School Ofsted Rating: Good   Pupils: 82   Distance:0.7		$\checkmark$			
5	Roydon Primary School Ofsted Rating: Good   Pupils: 261   Distance:0.71		<b>✓</b>			
<b>6</b>	Bressingham Primary School Ofsted Rating: Good   Pupils: 142   Distance:2.38		$\checkmark$			
7	Scole Church of England Primary Academy Ofsted Rating: Good   Pupils: 51   Distance:2.41		$\checkmark$			
8	Wortham Primary School Ofsted Rating: Outstanding   Pupils: 102   Distance:2.55		$\checkmark$			

## Area **Schools**





		Nursery	Primary	Secondary	College	Private
9	Burston Community Primary School Ofsted Rating: Good   Pupils: 36   Distance:2.7		$\checkmark$	0		
10	Mellis Church of England Primary School Ofsted Rating: Good   Pupils: 154   Distance:3.3		igstar			
10	All Saints Church of England Voluntary Aided Primary School, Winfarthing Ofsted Rating: Good   Pupils: 27   Distance: 3.55		$\checkmark$			
12	Dickleburgh Church of England Primary Academy (With Pre-School) Ofsted Rating: Outstanding   Pupils: 187   Distance:3.84		$\checkmark$			
<b>13</b>	Hartismere School Ofsted Rating: Outstanding   Pupils: 1063   Distance:3.84			$\checkmark$		
14	St Peter and St Paul Church of England Primary School, Eye Ofsted Rating: Good   Pupils: 181   Distance:4.19		<b>✓</b>	0		
<b>1</b> 5	St Botolph's Church of England Voluntary Controlled Primary School Ofsted Rating: Good   Pupils: 177   Distance:4.62		$\checkmark$			

**St Andrew's CofE VA Primary School, Lopham**Ofsted Rating: Requires improvement | Pupils: 25 | Distance: 5.06

### Area

### **Transport (National)**





#### National Rail Stations

Pin	Pin Name	
•	Diss Rail Station	0.85 miles
2	Attleborough Rail Station	10.26 miles
3	Eccles Road Rail Station	8.75 miles



#### Trunk Roads/Motorways

Pin	Name	Distance
1	M11 J9	44.41 miles
2	M11 J10	45.13 miles
3	M11 J11	44.85 miles
4	M11 J8	51.87 miles
5	M11 J13	44.82 miles



### Airports/Helipads

Pin	Pin Name	
1	Southend-on-Sea	58.27 miles
2	Stansted Airport	49.01 miles
3	Manston	71.92 miles
4	Luton Airport	71.54 miles



### Area

### **Transport (Local)**





#### Bus Stops/Stations

Pin	Name	Distance
1	Bus Station	0.14 miles
2	Roydon Road	0.21 miles
3	Hall Hills	0.28 miles
4	Taylor Road	0.2 miles
5	Taylor Road	0.21 miles



#### **Local Connections**

Pin	Name	Distance
1	Wymondham Abbey (Mid Norfolk Railway)	13.53 miles



### Ferry Terminals

 Pin	Name	Distance
1	Reedham Ferry South	22.7 miles

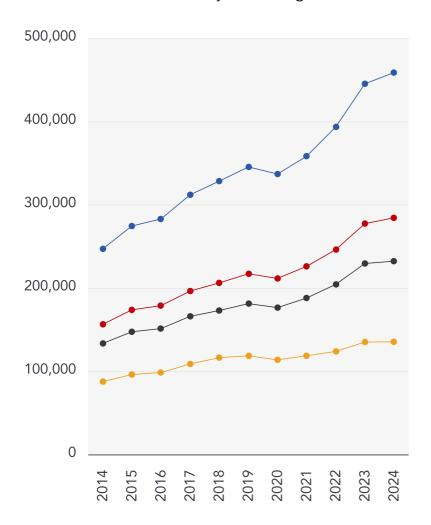


### Market

### **House Price Statistics**



10 Year History of Average House Prices by Property Type in IP22



Detached

+85.73%

Semi-Detached

+81.75%

Terraced

+74.03%

Flat

+54.55%

## Whittley Parish | Diss About Us





#### Whittley Parish | Diss

At Whittley Parish, we strive to offer the best experience for all of our valued clients. We employ an experienced team and support our people with the best processes, cutting edge technology, marketing and training. We continue to improve and learn from feedback to strive to be the best at what we do and achieve.

Our proactive approach combined with advertising across four major property portals (Rightmove, Zoopla, onthemarket.com and Primelocation) as well as on social media platforms; coupled with our large database of registered applicants allows us to promote our properties to the widest target market.

With family roots still at the heart of all operations, Alex Parish ensures the original ethos and vision continues to run throughout the company's core, never comprising the personal service its reputation has been built upon.



## Whittley Parish | Diss **Testimonials**



#### **Testimonial 1**



It was a pleasure doing business with the Attleborough branch. Kept to every promise made and acted really fast. Made a stressful time far less stressful.

**Testimonial 2** 



We asked Whittley Parish Diss to carry out a house valuation for us. Alex Parish came to do the job - he was kind, considerate and professional. The process was thorough but yet quick and easy for us. We couldn't ask for more - many thanks.

**Testimonial 3** 



The whole team at Whitley Parish were first class from first introduction to final sale. With lots of estate agents in the Long Stratton area, this is the only one you need to know. Excellent would highly recommend.



/whittleyparishmanagementltd



/whittleyparish



/whittleyparish/?hl=en



## Whittley Parish | Diss Data Quality

We are committed to comprehensive property data being made available upfront to make the home buying and selling process quicker, easier and cheaper. This is why we have partnered with Sprift, the UK's leading supplier of property-specific data.



## Contains public sector information licensed under the Open Government License v3.0

The information contained within this report is for general information purposes only and to act as a guide to the best way to market your property for the asking price.

Sprift Technologies Ltd aggregate this data from a wide variety of sources and while we endeavour to keep the information up to date and correct, we make no representations or warranties of any kind, express or implied, about the completeness, accuracy, reliability, of the information or related graphics contained within this report for any purpose.

Any reliance you place on such information is therefore strictly at your own risk. In no event will we be liable for any loss or damage including without limitation, indirect or consequential loss or damage, or any loss or damage whatsoever arising from loss of data or profits arising out of, or in connection with, the use of this report.



#### Whittley Parish | Diss

4-6 Market Hill Diss IP22 4JZ 01379640808

admin@whittleyparish.com https://www.whittleyparish.com/





















