



See More Online

MIR: Material Info

The Material Information Affecting this Property

Wednesday 13th November 2024



OAKFIELD ROAD, WHICKHAM, NEWCASTLE UPON TYNE, NE16

Walkersxchange Estate Agents

2a Gateshead Road, Sunniside 0191 440 8173 chris@walkersxchange.com www.walkersxchange.com/





Property **Overview**





Property

Туре:	Terraced	Tenure:	Freehold
Bedrooms:	3		
Floor Area:	1,044 ft ² / 97 m ²		
Plot Area:	0.04 acres		
Year Built :	1967-1975		
Council Tax :	Band C		
Annual Estimate:	£2,179		
Title Number:	TY153822		

Local Area

Local Authority:	Gateshead	Estimated Broadband Speeds (Standard - Superfast - Ultrafast)		
Conservation Area:	No			
Flood Risk: • Rivers & Seas	No Risk	11	1000	
 Rivers & Seas Surface Water 	Very Low	∎∎ mb/s	mb/s	

Mobile Coverage:

(based on calls indoors)



Satellite/Fibre TV Availability:



7





Planning records for: 133 Oakfield Road Whickham Whickham NE16 5RZ

Reference	- Gateshead/DC/15/00418/HHA
Decision:	Decided
Date:	18th May 2015
Descriptio Constructio	n: on of front porch

Planning records for: 165 Oakfield Road Whickham Newcastle Upon Tyne NE16 5RZ

Reference - Gateshead/DC/15/00808/CPL		
Decision:	Decided	
Date:	11th August 2015	
Description: CERTIFICATE OF PROPOSED LAWFUL USE: Rear single storey extension with pitched roof over		



Gallery Photos





















Gallery Photos





















Gallery Photos





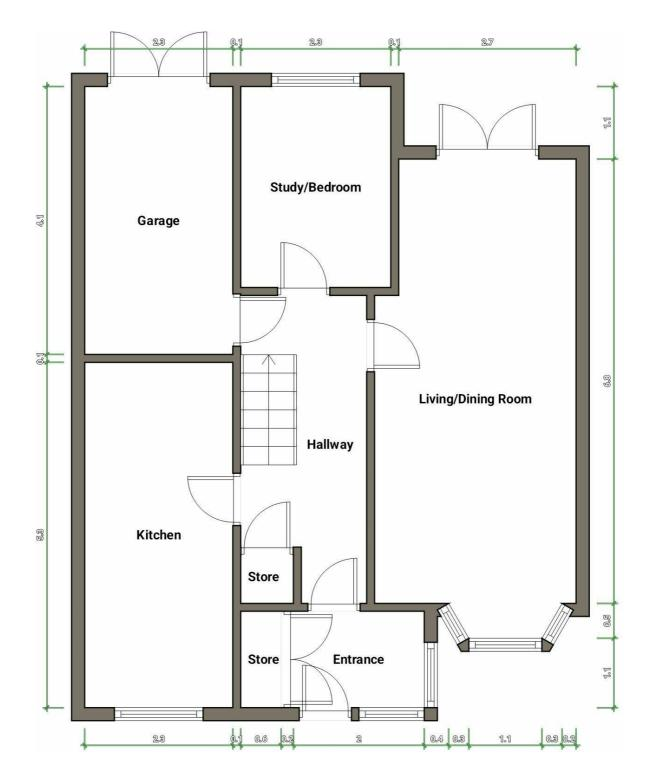








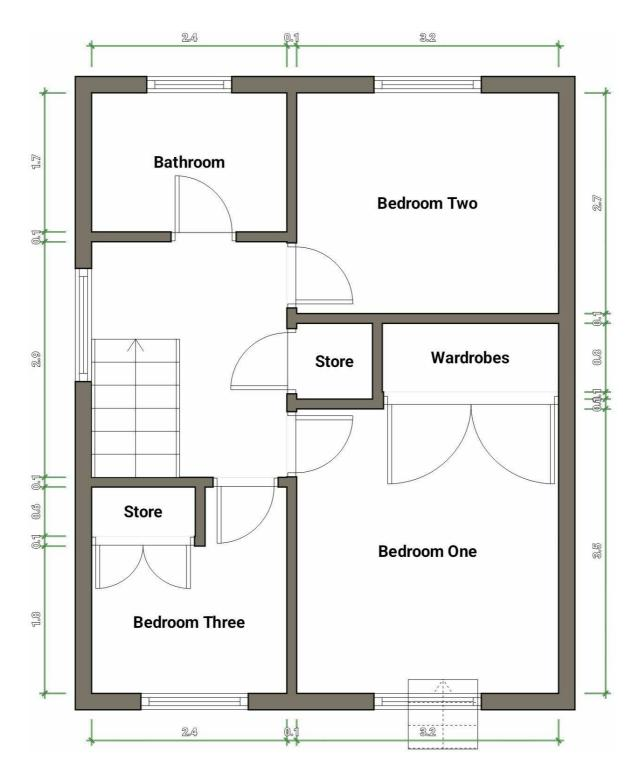
OAKFIELD ROAD, WHICKHAM, NEWCASTLE UPON TYNE, NE16







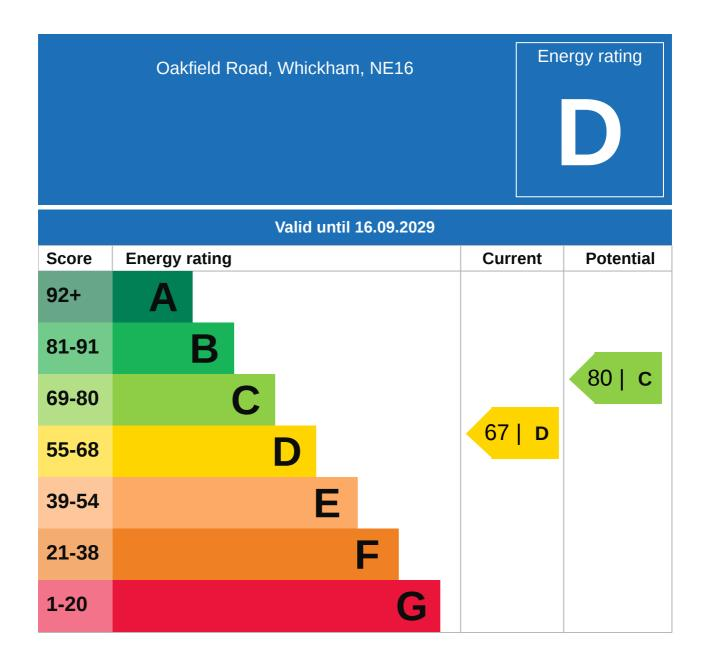
OAKFIELD ROAD, WHICKHAM, NEWCASTLE UPON TYNE, NE16





Property EPC - Certificate







Property EPC - Additional Data



Additional EPC Data

Property Type:	House
Build Form:	Semi-Detached
Transaction Type:	Rental (private)
Energy Tariff:	Single
Main Fuel:	Mains gas (not community)
Main Gas:	Yes
Flat Top Storey:	No
Top Storey:	0
Glazing Type:	Double glazing installed during or after 2002
Previous Extension:	2
Open Fireplace:	0
Ventilation:	Natural
Walls:	Cavity wall, as built, no insulation (assumed)
vvans.	Cavity wail, as built, no insulation (assumed)
Walls Energy:	Poor
	•
Walls Energy:	Poor
Walls Energy: Roof:	Poor Pitched, 100 mm loft insulation
Walls Energy: Roof: Roof Energy:	Poor Pitched, 100 mm loft insulation Average
Walls Energy: Roof: Roof Energy: Main Heating: Main Heating	Poor Pitched, 100 mm loft insulation Average Boiler and radiators, mains gas
Walls Energy: Roof: Roof Energy: Main Heating: Main Heating Controls:	Poor Pitched, 100 mm loft insulation Average Boiler and radiators, mains gas Programmer, room thermostat and TRVs
Walls Energy: Roof: Roof Energy: Main Heating: Main Heating Controls: Hot Water System: Hot Water Energy	Poor Pitched, 100 mm loft insulation Average Boiler and radiators, mains gas Programmer, room thermostat and TRVs From main system
Walls Energy: Roof: Roof Energy: Main Heating: Main Heating Controls: Hot Water System: Hot Water Energy Efficiency:	Poor Pitched, 100 mm loft insulation Average Boiler and radiators, mains gas Programmer, room thermostat and TRVs From main system Good

Area Schools



Winlaton	Whickham 72 Wetiocentre 71 Dunston 70 Dunston 70 Dunston 70 Dunston 70 Dunston 70 Dunston 70 Dunston 6 Gateshead Quays
Winlaton Mill - Derwent Walk Country Park Derwenthaugh - Country	Fell 5 2 7 Watergate
Lockhaugh Park	4 B6316 B6316 B6316

		Nursery	Primary	Secondary	College	Private
•	Whickham Parochial Church of England Primary School Ofsted Rating: Good Pupils: 210 Distance:0.19					
2	Gibside School Ofsted Rating: Outstanding Pupils: 195 Distance:0.23		\checkmark			
3	Fellside Community Primary School Ofsted Rating: Good Pupils: 231 Distance:0.23					
4	Clover Hill Community Primary School Ofsted Rating: Good Pupils: 205 Distance:0.28					
5	Whickham School Ofsted Rating: Good Pupils: 1673 Distance:0.41					
6	Front Street Community Primary School Ofsted Rating: Outstanding Pupils: 410 Distance:0.87					
Ø	Washingwell Community Primary School Ofsted Rating: Good Pupils: 175 Distance:0.94					
8	Swalwell Primary School Ofsted Rating: Good Pupils: 151 Distance:1.07					



Area Schools



	e 13	St. Peter's Gateshead
Greenside	Swaiweii	Bunston Mount Pleasant Pel Bensham Deckham
Winlaton M Lockhaugh		68 Lobley Hill Low Fell
High Spen Highfield	Sunniside	Wrekenton
Chopwell Chopwell Wood B6314		Lamesley 66 66 1

		Nursery	Primary	Secondary	College	Private
Ŷ	St Mary's Catholic Primary School, Whickham Ofsted Rating: Good Pupils: 198 Distance:1.14					
10	Parkhead Community Primary School Ofsted Rating: Good Pupils: 323 Distance:1.39					
	Winlaton West Lane Community Primary School Ofsted Rating: Good Pupils: 366 Distance:1.79					
12	Dunston Hill Community Primary School Ofsted Rating: Good Pupils: 387 Distance:1.82					
13	Kingsmeadow Community Comprehensive School Ofsted Rating: Good Pupils: 970 Distance:1.82					
14	Sacred Heart Catholic Primary School, Byermoor Ofsted Rating: Outstanding Pupils: 232 Distance:1.91					
(15)	St Joseph's Catholic Primary School, Blaydon Ofsted Rating: Good Pupils: 205 Distance:1.96					
16	Blaydon West Primary School Ofsted Rating: Good Pupils: 194 Distance:2					



Area Transport (National)



National Rail Stations

Pin	Name	Distance
	Blaydon Rail Station	2.1 miles
2	Metrocentre Rail Station	1.84 miles
3	Dunston Rail Station	2.22 miles



Trunk Roads/Motorways

Pin	Name	Distance
1	A1(M) J65	5.86 miles
2	A1(M) J63	7.06 miles
3	A194(M) J1	6.08 miles
4	A1(M) J64	6.63 miles
5	A194(M) J2	6.58 miles



Airports/Helipads

Pin	Name	Distance
1	Airport	6.93 miles
2	Teesside Airport	31.19 miles
3	Leeds Bradford Airport	73.93 miles
4	Irthington	44.13 miles



Area Transport (Local)



Bus Stops/Stations

Pin	Name	Distance
	Blaydon Bus Station	2.07 miles
2	Metrocentre	1.85 miles
3	Metrocentre Interchange	1.84 miles
4	Winlaton Bus Station	1.82 miles
5	Winlaton Bus Station Stand D	1.83 miles





Local Connections

Pin	Name	Distance
•	St James (Tyne and Wear Metro Station)	3.84 miles
2	Central Station (Tyne and Wear Metro Station)	3.77 miles
3	Gateshead (Tyne and Wear Metro Station)	3.92 miles

Ferry Terminals

Pin	Name	Distance
1	Newcastle International Ferry Terminal	10.42 miles



Walkersxchange Estate Agents Data Quality

We are committed to comprehensive property data being made available upfront to make the home buying and selling process quicker, easier and cheaper. This is why we have partnered with Sprift, the UK's leading supplier of propertyspecific data.



Contains public sector information licensed under the Open Government License v3.0

The information contained within this report is for general information purposes only and to act as a guide to the best way to market your property for the asking price.

Sprift Technologies Ltd aggregate this data from a wide variety of sources and while we endeavour to keep the information up to date and correct, we make no representations or warranties of any kind, express or implied, about the completeness, accuracy, reliability, of the information or related graphics contained within this report for any purpose.

Any reliance you place on such information is therefore strictly at your own risk. In no event will we be liable for any loss or damage including without limitation, indirect or consequential loss or damage, or any loss or damage whatsoever arising from loss of data or profits arising out of, or in connection with, the use of this report.

